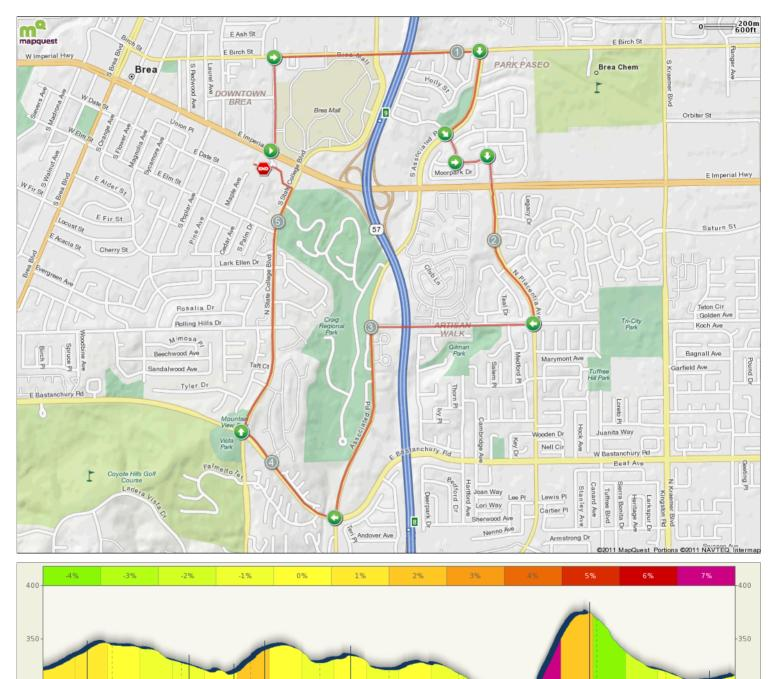


Starts In Brea, California

5.33 miles



2.5

Feet (Y) / Miles (X)

3.5

Description

1.5

300

250

4.5

Copyright 2008 MapMyFitness, Inc

300



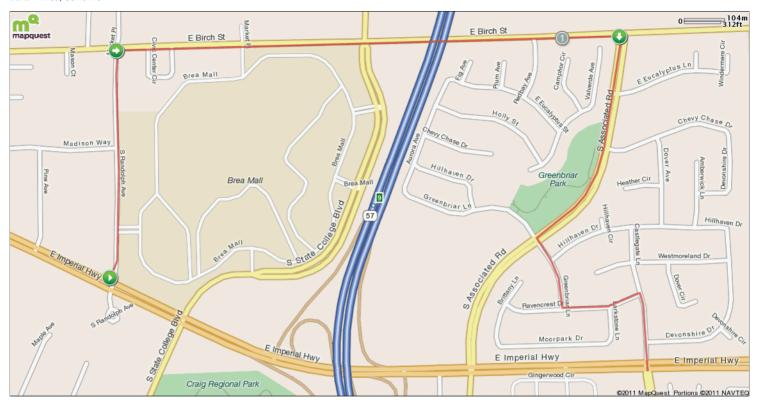
Starts In Brea, California

Notes			
AT		FOR	NOTES
START		1811ft	Head north on S Randolph Ave toward Brea Mall Way
			East
0.34 mi.	•	4172ft	Head east on E Birch St toward Civic Center Cir
1.13 mi.	•	1833ft	Head south on S Associated Rd toward Greenbriar Ln
			South
1.48 mi.	③	605ft	Head southeast on Greenbriar Ln toward S Associated Rd
			Southeast
1.59 mi.	\odot	650ft	Head east on Ravencrest Dr toward Larkstone Ln
			East
1.72 mi.	(3)	13ft	Head east on Ravencrest Dr toward Castlegate Ln
			South
1.72 mi.		617ft	Turn right onto Castlegate Ln

Notes		FOR	NOTES
1.84 mi.		127ft	Continue onto Placentia Ave
1.86 mi.		2762ft	Slight right to stay on Placentia Ave
2.38 mi.	•	3302ft	Head west on Rolling Hills Dr toward Medford Pl
			West
3.01 mi.	0	15ft	Turn right onto N Associated Rd
3.01 mi.	•	3864ft	Head south on N Associated Rd toward Rolling Hills Dr
	①		South
3.74 mi.	•	2583ft	Head west on E Bastanchury Rd toward Mountain Ridge Dr
			West
4.23 mi.		1 mi 682ft	Head north on N State College Blvd toward Delicata Dr
			North
5.36 mi.			



Starts In Brea, California

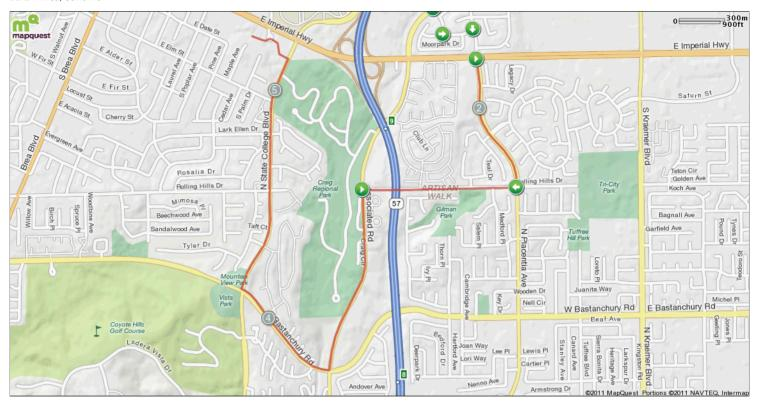


Notes			
AT		FOR	NOTES
START	D	1811ft	Head north on S Randolph Ave toward Brea Mall Way
	\bigcirc		East
0.34 mi.	(-)	4172ft	Head east on E Birch St toward Civic Center Cir
1.13 mi.	•	1833ft	Head south on S Associated Rd toward Greenbriar Ln
	O		South
1.48 mi.	3	605ft	Head southeast on Greenbriar Ln toward S Associated Rd
			Southeast

Notes			
AT		FOR	NOTES
1.59 mi.	\odot	650ft	Head east on Ravencrest Dr toward Larkstone Ln
			East
1.72 mi.	3	13ft	Head east on Ravencrest Dr toward Castlegate Ln
	U		South
1.72 mi.	•	617ft	Turn right onto Castlegate Ln
1.84 mi.	①	127ft	Continue onto Placentia Ave
This segment	shows	0.38 mi. (2,013 ft.)	of your route.



Starts In Brea, California



1.86 mi. 2.38 mi. 3.01 mi.	(1) (1) (1) (1) (1) (1) (1) (1) (1) (1)	FOR 2762ft 3302ft	NOTES Slight right to stay on Placentia Ave Head west on Rolling Hills Dr toward Medford Pl
2.38 mi. 3.01 mi.	3 9 0		Head west on Rolling Hills Dr toward Medford Pl
3.01 mi.	(3)(2)(3)(4)(5)(6)(7)(7)(8)(9)(9)(9)(9)(9)(9)(9)(9)(9)(9)(9)(9)(9)(9)(9)(9)(9)(9)(9)(9)(9)(9)(9)(9)(9)(9)(9)(9)(9)(9)(9)(9)(9)(9)(9)(9)(9)(9)(9)(9)(9)(9)(9)(9)(9)(9)(9)(9)(9)(9)(9)(9)(9)(9)(9)(9)(9)(9)(9)(9)(9)(9)(9)(9)(9)(9)(9)(9)(9)(9)(9)(9)(9)(9)(9)(9)(9)(9)(9)(9)(9)(9)(9)(9)(9)(9)(9)(9)(9)(9)(9)(9)(9)(9)(9)(9)(9)(9)(9)(9)(9)(9)(9)(9)(9)(9)(9)(9)(9)(9)(9)(9)(9)(9)(9)(9)(9)(9)(9)(9)(9)(9)(9)(9)(9)(9)(9)(9)(9)(9)(9)(9)(9)(9)(9)(9)(9)(9)(9)(9)(9)(9)(9)(9)(9)(9)(9)(9)(9)(9)(9)(9)(9)(9)(9)(9)(9)(9)(9)(9)(9)<l< td=""><td>3302ft</td><td>Medford PI</td></l<>	3302ft	Medford PI
	O		147
			West
3.01 mi.		15ft	Turn right onto N Associated Rd
	•	3864ft	Head south on N Associated Rd toward Rolling Hills Dr
			South

Notes			
AT		FOR	NOTES
3.74 mi.	•	2583ft	Head west on E Bastanchury Rd toward Mountain Ridge Dr
			West
4.23 mi.		1 mi 682ft	Head north on N State College Blvd toward Delicata Dr
			North
5.36 mi.			
This segmen	nt shows	2.31 mi. (12,190 ft.	a) of your route.